

# Pritchard

# FIRESMART COMMUNITY ASSESSMENT REPORT

Prepared for

**Thompson Nicola Regional District** 

October 2019

Brittany Seibert, LFR

Frontline Operations Group, Ltd. | 11510 UPPER SUMMIT DRIVE, COLDSTREAM BC V1B 2B4

# Summary of Recommendations – Abbreviated

The FireSmart program provides detailed guidelines and recommendations to reduce home ignition potential during a wildfire. The recommendations made in this report must be considered *in addition* to those contained in the FireSmart *Protecting Your Community from Wildfire* manual. The following summary of recommendations is taken from Section 7 of this report, where additional detail and rationale is provided. These recommendations are specific for the community of Pritchard.

#### **Recommendations for Pritchard**

- Reduce the amount of highly combustible plants used in landscaping, such as cedar and juniper shrubs and hedges within Zone 1 (<10m from the home). Refer to the FireSmart Landscaping Guide for recommended vegetation and landscaping materials
- 2. If conifers are retained in Zone 1, consider the following:
  - a. Remove all ladder fuels (i.e. low-lying branches) within 2m reach of the ground
  - b. Remove all branches in contact with the home
  - c. Increase spacing between conifers preferably to 3m
- 3. Zone 2 (10-30m) and Zone 3 (30-100m) should focus on the removal of ladder fuels and increasing horizontal continuity of combustible vegetation (i.e. conifers). Utilize burning and livestock for fuel management of open grasses.
- 4. Fuels located on crown land within 100m of a resident's home should be assessed by a qualified professional to determine next course of action
- 5. Remove or store appropriately all combustibles in Zone 1 including personal items such as trailers, recreational vehicles, tools, building materials, etc.
- 6. Apply FireSmart principles to any outbuilding within 15m of a structure
- 7. Remove firewood stacks from Zone 1 during times of wildfire threat
- 8. Establish a 3m fuel free zone around propane tanks. Ensure relief valve functionality and that is directed away from the structure. Relocate 10m away from home, if possible.
- 9. When away for lengths of time during high wildfire threat, consider items such as rattan door mats, flammable patio furniture, children's toys, trash cans, BBQs, etc. as combustibles and store away
- 10. Create a local FireSmart Board and Community Plan to maintain awareness and community participation

# Table of Contents

Summary of Recommendations – Abbreviated	2
List of Figures	4
1.0 Introduction	5
2.0 Definition of Ignition Zone	6
3.0 Description of the Fire Environment	
3.1 Fuel Layers	7
3.2 Weather	
3.3 Topography	10
4.0 Site Description	11
4.1.1 O1 Fuel Type*4.1.2 C7 Fuel Type*	11
4.2 Fire Weather	12
4.3 Topography	12
4.4 Human Ignition Potential	13
5.0 Assessment Process	13
6.0 Observations and Issues	13
6.1 Roof Assemblies	14
6.2 Building Exteriors	14
6.3 Nearby Combustibles	15
6.3 Vegetation	16
7.0 Recommendations	
8.0 Successful FireSmart Mitigations	19
8.1 Fire-Resistant Roofing	19
8.2 Landscaping	20
9.0 Next Steps	20
10.0 Signature of Local FireSmart Representative	21
APPENDIX 1: Resources	22
APPENDIX 2: Community Wildfire Hazard Assessment form	22

# List of Figures

Figure 1 Pritchard Community	.5
Figure 2 FireSmart Canada utilizes the concept of priority zones surrounding a home to help residents prioritize their hazard reduction efforts. A home's immediate surroundings (Zones 1 and 1a) are of immediate concern to the homeowner and should be targeted aggressively to reduce ignition hazards the home.	
Figure 3 Wildland fuels can be described within three broad fuel layers: Ground fuels, surface fuels (to a height of 2m above the duff layer), and canopy fuels. Canopy fuels are also referred to as aerial fuels	
Figure 4 shows the relationship between temperature and relative humidity, as temperatures increase and the overall water content in the air does not change, relative humidity decreases. This affects fire behavior through the increased drying of fuels	10
Figure 5 Satellite imagery of Pritchard	12
Figure 6 Satellite imagery of Pritchard (northern neighborhood)	12
Figure 7 Contour map of Pritchard	13
Figure 8 The presence of nearby combustible debris (such as wood pallets, ladders, building materials etc.) and combustible plants pose a high risk to ignition of a building's exterior.	14
Figure 9 Personal items such as RVs, trailers, machinery, multiple vehicles, etc. are considered combustibles by FireSmart standards. Consideration should be given as to their location and proximity to vegetation and to a structure	15
Figure 10 Conifers by FireSmart standards should not be located with 10m of the home. However, some exceptions can be made for specific species such as Pondarosa Pine – which has evolved to survive in a wildfire prone environment. Hazard mitigation of this species, outside of total removal, should include removing ladder fuels, increasing the spacing between other trees and ensuring no contact is made wit the home. Needle litter accumulations should also be cleared from the yard.	:h
Figure 11 Typical fuel type seen within the Pritchard community	17
Figure 12 Fire-rated roofing material is proven to be highly resilient against home ignition during a wildfire event. Roof design can also contribute to mitigation of debris accumulation by minimizing valleys and pinch point where debris can be captured	19
Figure 13 This home demonstrates several FireSmart landscaping attributes. The gravel provides a non-combustible surface creating a break from direct flame contact to the home. Conifers have been removed up to 10m away and ladder fuels have been cleared. Leafy, deciduous plants are the preferred vegetation to be found in zone 1	d

# 1.0 Introduction

The FireSmart approach is designed to provide and effective management approach for preserving wildland living aesthetics while reducing community ignition potential during a wildland urban interface (WUI) fire. The program can be tailored for the adoption by any community and/or neighborhood association that is committed to ensuring its citizens maximum preparation for wildland fire. The following Community Assessment Report (CAR) is intended to be a resource for residents of Pritchard for carrying out the recommendations and actions.

The CAR was developed by a trained Local FireSmart Representative (LFR). This assessment addresses the wildfire-related characteristics of Pritchard. It examines the area's exposure to wildfire as it relates to ignition potential. The assessment does not focus on the specific homes, but examines the community as a whole.

Funding for the Thompson Nicola Regional District — Pritchard — FireSmart project was provided through the Community Resiliency Investment program and was provided by the Union of BC Municipalities. The grant enabled the regional district to retain the services of Frontline Operations Group to conduct the project.

Community assessment was carried out on August 29, 2019 by Brittany Seibert, LFR.

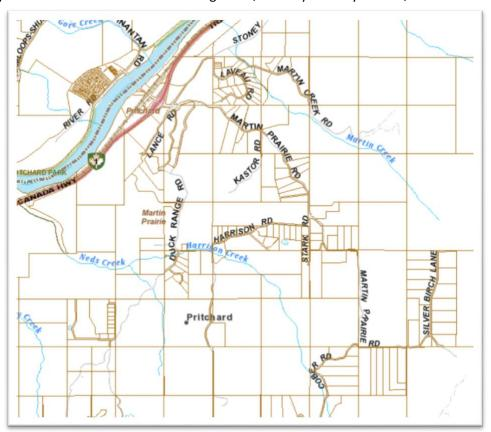


Figure 1 Pritchard Community

# 2.0 Definition of Ignition Zone

Pritchard is located in a wildfire environment. The wildland areas surrounding the community are typical ecosystems that have developed, historically, from frequent low intensity fires. With the introduction of modern forest protection policies, the typical fire cycle has been interrupted thus contributing to a host of cascading ecological effects including the buildup of forest fuels.

Wildfires will happen in the Thompson Nicola region – exclusion from wildfire is not a choice. In 2017 the province of British Columbia was subjected to one of the worst fire seasons in its history. Over 1.2 million hectares were burnt and roughly 65,000 residents were evacuated. The Thompson Nicola region alone saw one of the most devasting fires of that year, Elephant Hill. The fire discovered on July 6, 2017 continued to burn for another 76 days and consumed over 190,000 hectares. Over the course of the fire, over 120 homes were destroyed.

A house burns because of its relationship with everything in its surrounding home ignition. To avoid a home ignition, a homeowner must eliminate the wildfire's potential relationship with their house. This can be accomplished by interrupting the natural path a fire takes by clearing fuel from the home ignition. To accomplish this, flammable items such as excessive vegetation and flammable debris must be removed from the areas surrounding the structure. This will prevent ignition of fuel sources in proximity of the structure and prevent direct contact of flames with the home. Reducing the volume of fuels and reducing its ability to move vertically will affect the intensity of the wildfire as it nears the home.

Included in this assessment are observations made while visiting Pritchard. The assessment addresses the ease with which home ignitions can occur under <u>severe</u> wildfire conditions and how these ignitions might be avoided within the home ignition zones of affected residents. Pritchard residents can reduce the risk of structure loss during a wildfire by taking actions within their home ignition zones — which includes a house and its immediate surroundings within 100 metres (figure 2). Given the extent of these zones, the ignition zones of several homes sometimes overlap, and often spill over onto adjacent public or community land.

The results of the assessment indicate that wildfire behavior and subsequent losses will be dominated by the residential characteristics of this area. The good news is that residents will be able to substantially reduce their exposure to loss by addressing community vulnerabilities. Relatively small investments of time and effort will reap great rewards in wildfire safety.



Figure 2 FireSmart Canada utilizes the concept of priority zones surrounding a home to help residents prioritize their hazard reduction efforts. A home's immediate surroundings (Zones 1 and 1a) are of immediate concern to the homeowner and should be targeted aggressively to reduce ignition hazards to the home.

# 3.0 Description of the Fire Environment

Wildland fire behavior is influenced by the interaction of three broad environmental factors: fuel, weather and topography. Collectively these factors describe the fire environment and determine the intensity and rate of spread of a wildland fire. A working knowledge of the factors that characterize the fire environment is helpful for building an awareness of hazard mitigation at the site level.

#### 3.1 Fuels

In the context of wildland fire, fuel refers to the organic matter involved in combustion. In Canada, wildland fuels are classified into 16 fuel types within the Canadian Forest Fire Behavior Prediction (FBP) System. The FBP system is informed by the Canadian Forest Fire Danger Rating System (CFFDRS), which is the primary tool to obtain predictive wildfire management intelligence used by agencies across Canada.

When dealing with the wildland-interface environment fuel can extend beyond the surrounding vegetation. Fuels can include a structure's composition, neighboring buildings, vehicles and other combustible materials found around the home – see section 6.3

# 3.1.1 Fuel Layers

The structure and arrangement of fuels are described in terms of their horizontal and vertical continuity within three broad layers of the fuel complex – ground fuels, surface fuels and canopy (or aerial) fuels (Figure 3). Ground fuels occupy the *duff layer* and the uppermost portions of the soil mineral horizon. In general terms, the duff layer is comprised of decomposing organic material and is found beneath the litter layer and above the uppermost soil mineral horizon (A-horizon). The components of the duff layer

lack identifiable form due to decomposition (as opposed to the *litter layer*, which is composed of identifiable material).

The surface fuel layer begins above the duff layer and extends 2m vertically. Surface fuels are characterized by the litter layer (leaves, needles, twigs, cones, etc.) as well as plants and dead woody material up to a height of 2m. In some cases, surface fuels may act as *ladder fuels* that can carry fire from the surface fuel layer into the canopy layer.

Canopy fuels are the portions of shrubs and trees that extend from 2m above the duff layer, upwards to the top of the fuel complex. Certain tree species, such as several spruce species (Picea sp.) are characterized by branches extending down to the forest floor, whereby these lower branches act as ladder fuels. Other species, particularly those found in drier, fire-maintained ecosystems, such as Ponderosa pine, lack these ladder fuels and form a distinct separation between the surface fuel layer and canopy fuel layer.

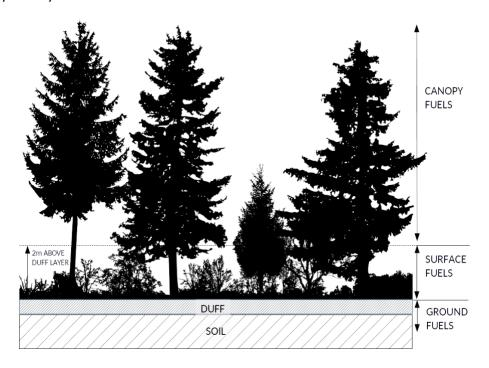


Figure 3 Wildland fuels can be described within three broad fuel layers: Ground fuels, surface fuels (to a height of 2m above the duff layer), and canopy fuels. Canopy fuels are also referred to as aerial fuels

#### 3.1.2 Fuel Size

Wildland fuel can be further described in terms of relative size – so called *fine fuels* and *coarse* or heavy fuels. Fine fuels include leaves and conifer needles, grasses, herbs, bark flakes, lichen, twigs etc. Large branches, downed logs and other large woody material are considered coarse or heavy fuels. Fine fuels have a higher surface area to volume ratio than coarse fuels, and this characteristic influences the rate of drying and ease of ignition.

With a higher surface area to volume ratio than course fuels, fine fuels are more readily influenced by changes in environmental conditions (e.g. relative humidity, wind, precipitation etc.). As well, dead fine fuels react to changes in environmental conditions at a relatively faster rate than green (i.e. live) fine

fuels.

When available to burn, fine fuels ignite more easily and spread fire faster than coarser fuels. This characteristic makes fine fuels particularly susceptible to ignition from firebrands (or embers). Additionally, fine fuels are more susceptible to becoming firebrands – mobile ignition sources – as they are lighter and more easily made airborne. Finally, fine fuels take a shorter time to burn out than coarser fuels.

For any given fuel, the more there is and the more continuous it is, the higher the intensity of the fire will be and the faster the fire will spread.

#### 3.2 Weather

Weather condition affect the moisture content of wildland fuels and influence the rate of spread and intensity of a wildland fire. Weather is the most dynamic element of the fire environment and the most challenging to assess and forecast. There are four main components of weather to consider when discussing wildland fire behavior: wind, temperature, relative humidity and precipitation.

#### 3.2.1 Wind

Wind speed and direction influences the rate and direction of spread of a wildland fire. The application of wind on open flame has the effect of tilting the flame away from the wind, and, in the case of wildland fire, placing the flame into closer proximity (or contact) with downwind fuels thus contributing to fire spread.

Wind can also contribute to a preheating effect on fuel immediately downwind from open flame. Wind hastens the drying process of exposed fuel, with the rate of drying being a function of the surface to volume ratio. Having a relatively higher surface area to volume ratio, fine fuel moisture content is affected to a greater degree by wind when compared to coarse fuel.

Lastly, wind can also influence the ignition of a new wildland fire through its contribution to spotting. Ignited fine fuels – that have become airborne through rising thermal air – can be carried by wind over the course of large distances. These firebrands result in the ignition of new fuels cultivating in new fires.

#### 3.2.2 Temperature and Relative Humidity

Temperature and relative humidity have a close and inverse relationship — as temperature increases, relative humidity decreases. This is because relative humidity is the percent of water vapor in the air compared to what would be present if it were saturated. As air is heated through increasing temperatures, its ability to hold more moisture also increases. However, without the introduction of more moisture the percentage decreases.

rH= <u>Amount of moisture currently in the air</u> x 100
Amount of moisture air can hold

The moisture content of wildland fuel is constantly seeking to equalize with moisture content of the surrounding air. This effect is most pronounced in dead fuel. When the relative humidity is high, dead

fine fuels will readily absorb moisture from the air and conversely, when the relative humidity is low, dead fine fuels will readily give up moisture to the air.

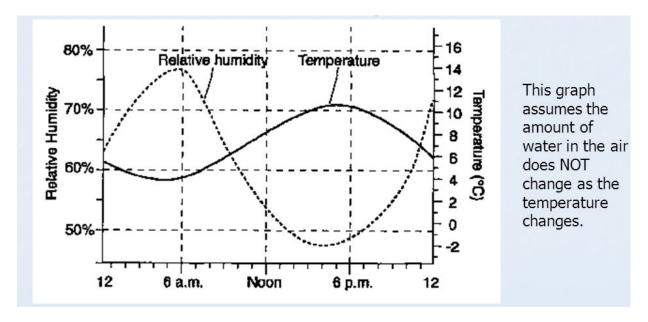


Figure 4 shows the relationship between temperature and relative humidity, as temperatures increase and the overall water content in the air does not change, relative humidity decreases. This affects fire behavior through the increased drying of fuels

# 3.2.3 Precipitation

The effect of moisture on wildland fuel is dependent on the size and state of the fuel. The moisture content of dead fine fuel is highly reactive to changes in relative humidity, precipitation and wind. Fine fuels require less precipitation to reach saturation than course fuels, and in turn, dry out at a faster rate.

Precipitation's arrival in the form of thunderstorms can inadvertently increase fire behavior, even if for short time. Thunderstorms can generate large influxes in wind through in and out flows, and downdrafts which have adverse effects on fire behavior.

# 3.3 Topography

In the context of the fire environment, topography refers to the shape and features of the landscape. Of all the topography factors in fire behavior, the primary importance for an understanding of fire behavior is slope. When all other factors are equal, a fire will spread faster up a slope than it would across flat ground. When a fire burns on a slope, the upslope fuel particles are closer to the flame compared to the downslope fuels. This pre-heating effect on upslope fuels contributes to fast upslope fire spread. As well, hot air rising along the slope tilts the flame uphill which further increasing the ease of ignition of upslope fuels.

Topography influences fire behavior principally by the steepness of the slope. However, the configuration of the terrain such as narrow draws, saddles and so forth can also influence fire spread and intensity. Slope aspect (i.e. the cardinal direction that a slope faces) determines the amount and quality of solar radiation that a slope will receive, which in turn influences plant growing conditions and drying rates.

# 4.0 Site Description

The Pritchard community located approximately 39km east of Kamloops, BC along the Trans-Canada Highway (HWY 1). It is bordered by Monte Creek to the west (16km) and has the South Thompson River dividing the north and southern Pritchard communities.

The community is quite expansive, with the highest density of home located on the north shore of the South Thompson River inside the perimeter of Gerella Rd., Decamillis Rd., River Rd., and Foort Rd. There are ~120 homes in this neighborhood and another ~50-100 homes located to the south of the River. The north and south "neighborhoods" are accessed via HWY 1/Pinantan Rd. junction and HWY 1/Martin Prairie Rd. respectively. Both "neighborhoods" contain several looped road systems and both contain secondary route to neighboring communities (i.e. north to Pinantan Lake or southwest to Monte Creek).

All structures feature a variety of ember accumulator features such as complex roof shapes, deck configurations and open (unsheathed) deck constructions and open carports. Lots are of varying sizes, with distances averaging between 10-20m in the northern neighborhood. To the south, most homes can be found with upwards of 100m or more between one another. Most of the natural vegetation on the properties has been retained with additions of planted trees, hedges and ornamental plants.

# 4.1 Fuel Type

Classifying fuel complexes in BC according the FBP fuel types is an imperfect process, given the diversity of ecosystems in the province in comparison to the rest of Canada. When considering FBP fuel types for a particular fuel complex, the actual species composition is of less importance than the overall stand structure characteristics. The FBP fuel types referenced below specify. Certain species not found in BC (e.g. red pine and eastern white pine, etc.), however the overall structural characteristics of the fuel types share similarities with the Pritchard site conditions. Herein lies the challenge of classifying certain BC forest types into a handful of FBP fuels types. In the Pritchard area, the most appropriate FBP fuel type(s) are:

#### 4.1.1 O1 Fuel Type\*

This fuel type is characterized by continuous grass cover, with no more than occasional trees or shrub clumps that do not appreciably affect fire behavior. Two subtype designations are available for grasslands; one for the matted grass condition common after snowmelt or in the spring (O1-a) and the other for standing dead grass common in late summer to early fall (O1-b). The proportion of cured or dead material in grasslands has a pronounced effect on fire spread there and must be estimated with care.

# 4.1.2 C7 Fuel Type\*

This fuel type is characterized by uneven-aged stands of ponderosa pine (*Pinus ponderosa* Laws.) and Douglas-fir (*Pseudotsuga menziesii* (Mirb.) Franco) in various proportions. Western larch (*Larix occidentalis* Nutt.) and lodgepole pine (*Pinus contorta* Dougl. ex Loud.) may be significant stand components on some sites and at some elevations. Stands are open, with occasional clumpy thickets of multi-aged Douglas-fir and/or larch as a discontinuous understory. Canopy closure is less than 50%

overall, although thickets are closed and often dense. Woody surface fuel accumulations are light and scattered. Except within Douglas-fir thickets, the forest floor is dominated by perennial grasses, herbs, and scattered shrubs. Within tree thickets, needle litter is the predominant surface fuel. Duff layers are nonexistent to shallow (<3 cm).

\*Excerpts from the CFFDRs FBP

#### 4.2 Fire Weather

The climatic conditions of the southern and central region of the Thompson-Nicola can be broadly characterized by warm, dry summers and cool winters. Pritchard can be characterized as a semi-arid climate.

# 4.3 Topography

Pritchard is located on the Thompson Plateau. The northern Pritchard community is located on the flats along the South Thompson River. The southern Pritchard community is spread out over an expansive area of increasing elevation. Slope will play a role in fire behavior in the southern community. Position of the home on the slope (i.e. top of slope versus set back on natural bench) will dictate the severity of the role slope will play in a home's ignition during a wildfire event.



Figure 5 Satellite imagery of Pritchard

Figure 6 Satellite imagery of Pritchard (northern neighborhood)

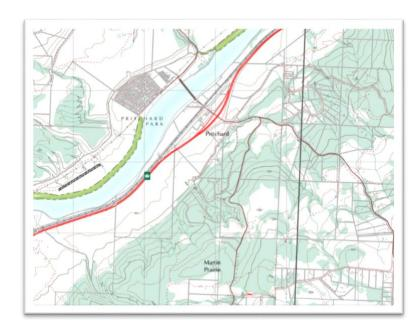


Figure 7 Contour map of Pritchard

# 4.4 Human Ignition Potential

There are opportunities for human caused wildfire ignitions in the Pritchard area that could lead to a wildfire event. The primary example of a human ignition source within this community would likely be excluded to poorly managed burning – including campfires – on private land. Highway 1's proximity to the community also increases potential of fire resulting from motor vehicle accidents and discarded ignition sources (i.e. cigarette butts). As well, a major railway is located along the southern shoreline of the river. History has shown ignition has occurred from sparks thrown from passing railcars. Highway 1 and the South Thompson River are likely to act as fuel breaks in this scenario.

#### 5.0 Assessment Process

The Pritchard community was assessed by Local FireSmart Representative, Brittany Seibert, during her visit on August 29, 2019. The community and adjacent vegetation within a least a 100m radius were assessed and observations were recorded using the *FCCRP Community Hazard Assessment Form* (see Appendix 2). The assessment process noted a number of attributes that contribute both negatively and positively towards the risk of property damage/loss due to a wildfire event.

As part of the FireSmart project – funded by the TNRD – a FireSmart public talk was given on the same day at a local resident's house in the Pritchard community. The objective of the talk was to educate home owners on the use of the *FireSmart Site and Structure Hazard Assessment Form* to help identify and prioritize hazards as they relate to wildland fire and their homes. The invitation was open to all members of the community and was advertised through the TRND's Facebook page. There were 2 residents in attendance.

#### 6.0 Observations and Issues

The following observations were noted during the community wildfire hazard assessment. See Appendix 2 to view the entire community wildfire hazard assessment form and notations.

#### 6.1 Roof Assemblies

A home's roof is the largest surface that is the most exposed to embers during a wildfire. Homes with a flammable wood shake roof have a much higher probability of igniting during a wildfire compared to a non-wood roofing system. Homes in the Pritchard community were seen to have fire-rate roofing materials. Roofs appeared to be in good condition with no accumulation of combustible debris. Clean roofs will mitigate the potential of burning debris that may challenge a roof's fire resistance and reduce the chance of igniting another fuel source.

Some structures around the community were seen to have wood roofs, particularly on older or abandoned outbuildings (i.e. old barns). The cause of concern for this is the potential of the outlying structure becoming a fuel source that can create embers or sustain enough radiant heat for home ignition. See section 6.3 for further detail

# 6.2 Building Exteriors

The Pritchard community contained an array of building exterior materials from fire-rated siding, such as log, to non-fire rated including vinyl and wood. However, risk factors associated with the exterior surface of a structure are less dependent on the characteristics of the exterior cladding system (e.g. stucco vs. cement board vs. vinyl siding etc.) and more dependent on the likelihood of direct flame contact and/or ember accumulation on the structure. Accumulated fuel along an exterior wall can negate the fire-resistant advantages that any particular exterior cladding system provides, should the fuel ignite (figure 8). The removal of fuel accumulations along any exterior wall should be of much greater concern than the actual composition of the wall itself.



Figure 8 The presence of nearby combustible debris (such as wood pallets, ladders, building materials etc.) and combustible plants pose a high risk to ignition of a building's exterior.

# 6.3 Nearby Combustibles

In the context of the structure and site hazard assessment, *nearby combustibles* refer to non-vegetative fuel, such as firewood, wood fences, sheds, vehicles etc. Many of these items are often overlooked as a fire hazard. Vehicles, trailers and RVS – such as ATVs – are often found parked near the home. These items all have the potential for ignition and therefore should be treated a risk for home ignition during a wildfire event.

Outbuildings are of particular concern if they located within 15m (45ft) of the home. Outbuildings pose a threat to the ignition of a home because they are able to sustain extreme radiant heat for over longer periods of time. As well, the additional risk of firebrand production poses a risk to any nearby structure. Any outbuilding that is located within 15m (45ft) should have FireSmart principles applied to mitigate its potential to ignite.



Figure 9 Personal items such as RVs, trailers, machinery, multiple vehicles, etc. are considered combustibles by FireSmart standards. Consideration should be given as to their location and proximity to vegetation and to a structure.

Firewood was a common combustible material seen throughout the community. Firewood is a serious fire danger as it will ignite and burn intensely during a wildfire event. Often firewood is located near the principal building and is often responsible for igniting interface buildings during a wildfire. Propane tanks can also pose as a significant threat to home ignition. As gases expand through extreme heating the relief valve will activate to relieve the building pressure. The intense release of gas can ignite from nearby fire and cause ignition of nearby fuel sources, including the home.

Direct flame contact is often thought of as the primary factor in home ignition and subsequent loss. However, recently it has become more apparent that ignition from firebrands is the most likely scenario. Because of this, innocuous items commonly found around the outside of a home may act as a combustible that could ignite the home. Flammable patio furniture (particularly seat cushions), sisal doormats and rats, or even a corn broom leaning against the house are all potential fuels that could ignite from ember accumulation.

# 6.3 Vegetation

Vegetation is assessed in three concentric zones around a home (Figure 2), with Priority Zone 1 (PZ-1) being the area occupying the first 10m (30ft) around the structure. More recently Zone 1a (PZ-1a), known as the *non-combustible zone*, has been added to distinguish the importance of the first 1.5m (4.5ft) from a structure. The quantity and condition of canopy, ladder and surface fuels are the key factors assessed.

In Pritchard, the predominant native tree species is Douglas fir with the occasional Ponderosa pine. However, majority of the fuel type within 100m of the community consisted of open grass and very little for overstory. There were several other planted species seen within the 100m radius of the community including various deciduous species and cedar and juniper hedges and shrubs. Deciduous tree species are the recommended vegetation to be planted within the PZ-1(a) as they are naturally resistive to intense wildland fire behavior. This is because the species lacks the ladder fuels for vertical fire growth, maintains a higher moisture content within its leaves, and has smooth, tight bark that makes it difficult for fire to climb.



Figure 10 Conifers by FireSmart standards should not be located with 10m of the home. However, some exceptions can be made for specific species such as Pondarosa Pine – which has evolved to survive in a wildfire prone environment. Hazard mitigation of this species, outside of total removal, should include removing ladder fuels, increasing the spacing between other trees and ensuring no contact is made with the home. Needle litter accumulations should also be cleared from the yard.

Conifer species on the other hand pose a significant risk when found within the PZ-1(a) – particularly species such as ornamental spruce. They offer easily accessible ladder fuels for wildland fire to reach the canopy and create large amounts of needle litter sustaining surface fire. Cedar and Juniper shrubs and hedges are also problematic from a home ignition perspective. These species are rich in organic volatile compounds and terpenes making them easily ignitable.

Most homes in the northern neighborhood of the Pritchard community have overlapping zones. In many cases, one home's Zone 1 is the adjacent home's Zone 1. This is a common characteristic of higherdensity WUI areas and it reinforces the view that many individual FireSmart efforts can increase the overall wildfire resilience of the entire neighborhood. Unfortunately, the same holds true when one (or more) homes aren't FireSmart and pose a threat to adjacent homes that are. Homes located to the south, this is less of an issue. Overlapping zones are more likely to apply to the outer zones of 2 and 3, which may fall onto neighboring private or public lands.

It is important for home owners to recognize that despite the (potential) lack of control over their outer zones, mitigations of PZ-1a and PZ-1 alone will still significantly reduce the risk of structure loss during a wildfire event.



Figure 11 Typical fuel type seen within the Pritchard community.

#### 7.0 Recommendations

FireSmart seeks to create a sustainable balance that will allow communities to live safely while maintaining environmental harmony in a wildland urban interface (WUI) setting. Homeowners already balance their decisions about fire protection measures against their desire for certain flammable components on the properties. It is important for them to understand the implications of the choices they're making. These traces directly relate to the ignitability of their home ignition zones during a wildfire.

A home owner/community must focus attention on the home and surrounding area and eliminate the

fires potential relationship with the house. This can be accomplished by disconnecting the house from high and/or low-intensity fire that could occur around it, and by being conscious of the devastating effects of wind driven embers.

The following section of this report provides recommendations for consideration by the Pritchard community concerning wildfire safety issues that were identified as priorities during the assessment:

- Removal of conifers and combustible plants within PZ-1a (0-1.5m) and PZ-1 (1.5-10m) will significantly reduce the fire hazard rating for structures and properties within the community.
  - Hesitancy to remove mature conifers can result in other mitigations such as:
    - Removal of ladder fuels (up to 2m)
    - Increase spacing of tree to 3m
    - Removal of all branches in contact with the home
- Removal of ladder fuels within PZ-2 (10-30m) and PZ-3 (30-100m) will help to decrease
  intensities in approaching flame fronts by reducing the fire from continuous crown fire to a
  more manageable surface fire. Increasing horizontal continuity to 3m separation is also
  recommended. Surface fuels (i.e. wild grasses) can be managed through condition-permitted
  burning and through livestock grazing year-round.
  - Priority zones (up to 100m from a home) that fall onto crown land should be assessed by a qualified professional to determine the next course of action.
- Personal items such as trailers/RVs, recreational vehicles, tools, building materials, etc. are all
  considered combustible and should be stored appropriately or removed from PZ-1 (>10m from
  home).
- Neighboring buildings such as sheds or detached garages located within 15m of the home should be considered as a fuel source. It is recommended that they have FireSmart mitigations completed to prevent ignition.
- Homes with firewood should have stacks a min. of 10m away from structures during the wildfire season. Firewood may be moved closer during times when wildfire threat is low (i.e. winter).
   Homeowners should remain vigilant on weather changes during shoulder seasons, as wildfire seasons have begun demonstrate earlier and later burning periods in the calendar year.
- Propane tanks should have a min. 3m fuel free zone established. Their relief valve should also be test for functionality and directed away from structures.
- When fire weather is severe and the home is unoccupied, homeowners should remember not to leave flammable items outside. This includes rattan doormats, flammable patio furniture, children's toys and trash cans.

It is recommended that the community come together to create FireSmart Community Plan regardless of the community's intention to seek FireSmart Community Recognition status. A FireSmart Community Plan is generally a simple action plan, comprised of at least three agreed-upon, doable action items that

will improve a community's wildfire readiness. The Community Plan can be modified with the passage of time and renewed with each new wildfire season.

# 8.0 Successful FireSmart Mitigations

When adequately prepared, a house can likely withstand a wildfire without the intervention of the fire service. Further, a house and its surrounding community can be both FireSmart and compatible with the area's ecosystem. The FireSmart Communities program is designed to enable communities to achieve a high level of protection against wildfire loss even as a sustainable ecosystem balance is maintained.

Other than the replacement of an unrated wood roof or replacing a flammable deck, most FireSmart hazard mitigations around the home are inexpensive and straightforward. In many ways, hazard mitigation and spring yardwork go together and can be scheduled as such. Most often it is the small things that a homeowner attends to that can make a big difference in whether their home will survive during a WUI fire. The following are good examples of small steps that homeowners within the Thompson Nicola Regional District have put in place that make their homes – and subsequently their community – more resilient to wildfire:

# 8.1 Fire-Resistant Roofing

Replacing a roof is one of the single-most expensive FireSmart improvements. The combination of a rate roof that is free of fuel accumulations is a big step to improving the survivability of a home during wildfire event.



Figure 12 Fire-rated roofing material is proven to be highly resilient against home ignition during a wildfire event. Roof design can also contribute to mitigation of debris accumulation by minimizing valleys and pinch point where debris can be captured

# 8.2 Landscaping

Simple landscaping changes to one's respective Zone 1 can make all the difference in preventing home ignition. Replacing bark mulch with rock, replacing conifers with deciduous, and utilizing low flammable plants within gardens are all great steps one can make towards increasing their home's resiliency. Maintaining a green lawn is the best standard however, a mowed lawn is still a fire-resistant lawn – grasses shorter than 10cm are less likely to burn intensely. Removal of dead leaves and pine needle litter will also help to reduce fuel sources within the yard.



Figure 13 This home demonstrates several FireSmart landscaping attributes. The gravel provides a non-combustible surface creating a break from direct flame contact to the home. Conifers have been removed up to 10m away and ladder fuels have been cleared. Leafy, deciduous plants are the preferred vegetation to be found in zone 1.

# 9.0 Next Steps

After reviewing the contents of this assessment and its recommendations, it is up to the Pritchard community to determine whether or not they will implement the recommendations. The recommendations and FireSmart guidelines noted above are proven and time-tested to be effective in reducing the risk of wildfire losses. It is believed that there is great potential for the community and its residents to work together to reduce the wildfire threat quickly and substantially by acting to mitigate priority issues.

Should the Pritchard community wish to seek FireSmart Community recognition status it is encouraged for them to contact the Local FireSmart Representative and to also create a FireSmart Board. A FireSmart Board is a multi-disciplinary group of volunteer representatives of the neighborhood or community who are responsible for driving the FireSmart initiative in their community and ensuring the

recognition criteria are met.

If the report and the recommendations are accepted and recognition will be sought, the Pritchard FireSmart Board will create agreed-upon, area-specific solutions to the FireSmart Community Assessment Report recommendations to prepare a FireSmart Community Plan in cooperation with their Local FireSmart representative and local fire agency personnel who may be acting as advisers.

If Pritchard seeks to achieve the national recognition as a FireSmart Community, the following standards should be incorporated into its FireSmart Community Plan:

- Sponsor a local FireSmart Board that maintains the FireSmart Community program and recognition status
- Continue to work with the Local FireSmart Representative or enlist the assistance of a WUI specialist to complete a FireSmart Community Plan which identifies agree-upon, achievable local solutions
- Invest a minimum of \$2.00 annually per capita in its local FireSmart Events and activities and activities (work done by municipal employees or volunteers\*, using municipal or other equipment, can be included, as can provincial/territorial grants dedicate to that purpose).
- Hold a FireSmart Event (e.g. FireSmart Day) each year that is dedicated to a local FireSmart project.
- Submit an application form or annual renewal application form with supporting information to FireSmart Canada. This application or renewal process documents continuing participation in the FireSmart Communities Program with respect to the above criteria.

# 10.0 Signature of Local FireSmart Representative

Signed:	Date signed:	
Brittany Seibert	October 25, 2019	Brittany Seibert, LFR Frontline Operations Group, Ltd. Brittany@frontlineops.ca

<sup>\*</sup> Volunteer hours are calculated at a rate of \$21 per hour or at the rate of service being voluntarily given

# **APPENDIX 1: Resources**

FireSmart Canada

https://www.firesmartcanada.ca

• FireSmart British Columbia

https://firesmartbc.ca

• FireSmart Begins at Home Assessment

https://firesmartbc.ca/wp-content/uploads/2019/07/FireSmart-Home-Assessment.pdf

• FireSmart Canada Community Recognition Program (FCCRP)

 $\frac{https://firesmartbc.ca/resource/how-to-apply-for-the-firesmart-canada-community-recognition-program-fccrp/$ 

https://firesmartbc.ca/wp-content/uploads/2019/01/FCCRP-Application-Form-1.pdf

• FireSmart Guide to Landscaping

https://www.firesmartcanada.ca/mdocs-posts/firesmart-guide-to-landscaping/

# APPENDIX 2: Community Wildfire Hazard Assessment form



This Community Wildfire Hazard Assessment form provides a written evaluation of the overall community wildfire hazard – the prevailing condition of structures, adjacent vegetation and other factors affecting the FireSmart status of a small community or neighbourhood. This hazard is based on the hazard factors and FireSmart recommended guidelines found in FireSmart:

Protecting Your Community from Wildfire (Partners in Protection, 2003) and will assist the Local FireSmart Representative in preparing the FireSmart Community Assessment Report. NOTE: Mitigation comments refer to the degree to which the overall community complies or fails to comply with FireSmart recommended guidelines with respect to each hazard factor

Community Name: Pritchard		Date: (mm/dd/yyyy) August 30, 2019
Assessor Name: Brittany Seibert Accompanying Community Member(s):		Accompanying Community Member(s):
Hazard Factor	Ref	Mitigation Comments
1. Roof Assemblies		
a. Type of roofs ULC rated (metal, tile, asphalt, rated wood shakes) unrated (unrated wood shakes)	2-5 3-21	All roofs seen were of fire rated roofs of either metal or asphalt
<ul> <li>b. Roof cleanliness and condition</li> <li>* Debris accumulation on roofs/in gutters; curleddamagedor missing roofing material; orany gaps that will allow ember entry or fire impingement beneath the roof covering</li> </ul>	2-6	Roofs seen appeared to be clear of debris and in good condition
2. Building Exteriors	•	
2.1 Materials		
a. Siding, deck and eaves	2-7 2-8 2-9	Mixture of siding throughout community. Residential area located on the north side of the river were mainly vinyl with some wood. Homes located on the south side mixture of log, vinyl and wood. Various mixture of deck compositions and design. Newer homes closed eaves; older log homes open eaves
b. Window and door glazings (single pane, sealed double pane)	2-10	Assumption is that homes have a min. of double paned glass windows with outbuildings likely to have single paned

c. Ember Accumulator Features (scarce to abundant)		All structures have a variety of ember accumulator features including roof shapes, deck configurations, open and unsheathed deck construction and gutters.
* Structural features such as open eaves, gutters, unscreened soffits and vents, roof valleys and unsheathed crawlspaces and under-deck areas		
d. Nearby Combustibles – firewood, fences, outbuildings	2-11	Firewood prevalent in community located to the south of the river. Several firewood stacks seen abutting homes and underneath decks. Outbuildings common throughout community.

Hazard Factor	Ref	Mitigation Comments	
3. Vegetation			
3.1 PZ-1: Vegetation - 0 - 10m from str	ucture		
a. Overstory forest vegetation     (treated vs. untreated)	2-14	North community: Deciduous overstory. Only a handful of properties (<5%) seen with conifer overstory	
		South community: Mixture of homes located in O1 fuel type (no overstory) and homes in dense C7.  Sparse or lone Ponderosa pine or douglas fir commonly seen near home	
b. Ladder fuels (treated vs untreated)	2-17	North community: Mainly deciduous plants within zone 1; combustible plants seen within zone were juniper bushes and cedar hedges	
		South community: Pondarosa pine and douglas fir both naturally and manually treated for ladder fuels (removal of lower branches). Tall unmaintained grass also a factor in ladder fuels.	
c. Surface fuels - includes landscaping mulches and flammable plants (treated vs untreated)	2-16	Lawns well maintained. Wild grasses appear to be kept short around homes to the south.	
3.2 PZ-2: Vegetation - 10 - 30m from s	tructure	es Page Reference 3-9	
a. Forest vegetation (overstory)     treated vs untreated	2-14	O1 and C7 (sparse and dense). Ponderosa pine and douglas fir primary species within community	
b. Ladder fuels treated vs untreated	2-17	Immature pine and fir as well as tall grasses	
c. Surface fuels treated vs untreated	2-16	Grass	
3.3 PZ-3: Vegetation - 30 - 100m from structures Page Reference 3-13 Provide mitigation comments on the prevailing PZ3 fuel type			
a. Lightfuel-deciduous-grass, shrubs		Grass	

Hazard Factor	Ref	Mitigation Comments
b. Moderate fuel - mixed wood – light to moderate surface and ladder fuels, shrubs	2-17	Sparse ponderosa pine in open C7 and O1
c. Heavyfuel-coniferous-moderate to heavy surface and ladder fuels, shrubs	2-14	Dense pockets of douglas fir and ponderosa pine alone north aspects of slope located on the south side of the river.
d. Logging slash, dead/down fuel accumulations	2-16	N/A
e. Diseased forest—without foliage vs with foliage		2009 fire visible from community (located to the south)
f. Fuel islands within community - treated vs untreated		N/A
4. Topography		
4.1 Slope (within 100m of structures)		
a. Slope - Flat or < 10 %, 10 – 30% or >30%	2-19	North – flat; south – variable. Areas of <10% with sections of up to 20%. Enough elevation gain from HWY 1 to community to the south that fire would likely be encourage to grow towards
4.2 Buildings setback on slopes >30 %, position on slope Provide mitigation comments on items a – c as applicable		
<ul> <li>a. Setbackfromtopofslope&gt;10m, or bottom of slope – valley bottom.</li> <li>b. Buildings located mid-slope</li> <li>c. Setback from top of slope &lt;10m, or upper slope</li> </ul>	2-12	North – N/A, South – Variable. Dependent on house location of slope. Several houses built in natural flat or benches while other built into mid or upper slopes.

Hazard Factor	Ref	Mitigation Comments		
5. Infrastructure - Access / Egress, Roads, Driveways and Signage				
•	5.1 Access Routes – Road Layout To FireSmart Recommended Guideline?			
a. Single Road or Looped Road	3-28	Multiple access/egress routes for both communities.		
5.2 Roads- width, grade, curves, bridge	es and	turnarounds		
a. To FireSmartRecommended Guideline?	3-30	N/A		
5.4 Fire Service Access / Driveways - 0	Grade,	Width/Length, Turnarounds		
a. To Fire Smart Recommended Guideline?	3-30	N/A		
5.5 Street Signs / House Numbers				
a. To Fire Smart Recommended Guideline?	3-30	N/A		
6. Fire Suppression - Water Supply, F	6. Fire Suppression - Water Supply, Fire Service, Homeowner Capability			
6.1 Water Supply				
a. Fire Service water supply – hydrants, static source, tender or no water supply	3-32	No hydrants seen, Local FD has a tender		
6.2 Fire Service				
a. Fire Service < 10 minutes or > 10 minutes, no fire service	2-25	Local FD with Kamloops IA/UC (30-40min). SPU unit as well as engine and tender		
6.3 Homeowners Suppression Equipment				
Shovel, grubbing tool, water supply,     sprinklers, roof-top access ladder	3-28	Home owners likely to have access to basic suppressions tools as well as access to machine owners/operators		

Hazard Factor	Ref	Mitigation Comments

7. Fire Ignition and Prevention - Utilities, Chimneys, Burn Barrel / Fire Pit, Ignition Potential			
7.1 Utilities			
a. To FireSmartRecommended	2-24	N/A	
Guideline?	'		
Guidelinie:			
7.2 Chimneys, Burn Barrel / Fire Pit			
a. To Fire Smart Recommended	2-22	N/A	
Guideline?			
Guideline:			
7.3 Ignition Potential Provide mitigation	comm	ents on items a – d as applicable	
a. Topographic features adversely	2-21	CN Rail on S side of River	
affect fire behaviour		Slope likely to encourage fire behaviour to the south of river	
b. Elevated probability of human or			
natural ignitions			
c. Periodic exposure to extreme fire			
weather or winds			
d. Other			
General Comments			