

Venables Valley

FIRESMART COMMUNITY ASSESSMENT REPORT

Prepared for

Thompson Nicola Regional District

October 2019

Brittany Seibert, LFR

Frontline Operations Group, Ltd. | 11510 UPPER SUMMIT DRIVE, COLDSTREAM BC V1B 2B4

Summary of Recommendations – Abbreviated

The FireSmart program provides detailed guidelines and recommendations to reduce home ignition potential during a wildfire. The recommendations made in this report must be considered *in addition* to those contained in the FireSmart *Protecting Your Community from Wildfire* manual. The following summary of recommendations is taken from Section 7 of this report, where additional detail and rationale is provided. These recommendations are specific for the community of Venables Valley but can be applied to any community with similar characteristics.

Recommendations for Venables Valley

- 1. Reduce the amount of highly combustible plants used in landscaping, such as cedar and juniper shrubs and hedges within Zone 1 (<10m from the home). Refer to the *FireSmart Landscaping Guide* for recommended vegetation and landscaping materials
- 2. If conifers are retained in Zone 1, consider the following:
 - a. Remove all ladder fuels (i.e. low-lying branches) within 2m reach of the ground
 - b. Remove all branches in contact with the home
 - c. Increase spacing between conifers preferably to 3m
- 3. Remove or store appropriately all combustibles in Zone 1 including personal items such as trailers, recreational vehicles, tools, building materials, etc.
- 4. Apply FireSmart principles to any outbuilding within 15m of a structure
- 5. Zone 2 (10-30m) and Zone 3 (30-100m) should focus on the removal of ladder fuels and increasing horizontal continuity of combustible vegetation (i.e. conifers)
- 6. Fuels located on crown land within 100m of a resident's home should be assessed by a qualified professional to determine next course of action
- 7. Remove firewood stacks from Zone 1 during times of wildfire threat
- 8. Establish a 3m fuel free zone around propane tanks. Test relief valves and ensure they're pointed away from structures. Relocate 10m away from home, if possible
- 9. When away for lengths of time during high wildfire threat, consider items such as rattan door mats, flammable patio furniture, children's toys, trash cans, BBQs, etc. as combustibles and store away
- 10. Create a local FireSmart Board and Community Plan to maintain awareness and community participation

Table of Contents

| Summary of Recommendations – Abbreviated | 2 |
|---|--------|
| List of Figures | 4 |
| 1.0 Introduction | 5 |
| 2.0 Definition of Ignition Zone | 6 |
| 3.0 Description of the Fire Environment | 7 |
| 3.1 Fuel Layers | 7 |
| 3.2 Weather | 9 9 |
| 3.3 Topography | 10 |
| 4.0 Site Description | 11 |
| 4.1 Fuel Type | 11 |
| 4.2 Fire Weather | 12 |
| 4.3 Topography | 12 |
| 4.4 Human Ignition Potential | 13 |
| 5.0 Assessment Process | 13 |
| 6.0 Observations and Issues | 13 |
| 6.1 Roof Assemblies | 14 |
| 6.2 Building Exteriors | 14 |
| 6.3 Nearby Combustibles | 15 |
| 6.4 Vegetation | 16 |
| 7.0 Recommendations | 18 |
| 8.0 Successful FireSmart Mitigations | 19 |
| 8.1 Fire-Resistant Roofing | 19 |
| 8.2 Landscaping | 20 |
| 9.0 Next Steps | 21 |
| 10.0 Signature of Local FireSmart Representative | 22 |
| APPENDIX 1: Resources | 23 |
| APPENDIX 2: Community Wildfire Hazard Assessment form | 1 |

List of Figures

| Figure 1 Venables Valley5 |
|---|
| Figure 2 FireSmart Canada utilizes the concept of priority zones surrounding a home to help residents prioritize their hazard reduction efforts. A home's immediate surroundings (Zones 1 and 1a) are of immediate concern to the homeowner and should be targeted aggressively to reduce ignition hazards to the home |
| Figure 3 Wildland fuels can be described within three broad fuel layers: Ground fuels, surface fuels (to a height of 2m above the duff layer), and canopy fuels. Canopy fuels are also referred to as aerial fuels8 |
| Figure 4 shows the relationship between temperature and relative humidity, as temperatures increase and the overall water content in the air does not change, relative humidity decreases. This affects fire behavior through the increased drying of fuels |
| Figure 5 Satellite imagery of the Venables Valley community12 |
| Figure 6 Contour map of Venables Valley13 |
| Figure 7 Roofs with accumulation of combustible debris pose a risk of igniting the roof itself and other nearby combustibles14 |
| Figure 8 Efforts made by the community to reduce both vertical and horizontal continuity will effectively help to keep fire behavior intensities down should a wildfire move though the community17 |
| Figure 9 Example of the fuel type transition from O1 to C7 within the Venables Valley community17 |
| Figure 10 Fire-rated roofing material is proven to be highly resilient against home ignition during a wildfire event. Roof design can also contribute to mitigation of debris accumulation by minimizing valleys and pinch point where debris can be captured20 |
| Figure 11 This home demonstrates several FireSmart landscaping attributes. The gravel provides a non-combustible surface creating a break from direct flame contact to the home. Conifers have been removed up to 10m away and ladder fuels have been cleared. Leafy, deciduous plants are the preferred vegetation to be found in zone 1 |
| |

1.0 Introduction

The FireSmart approach is designed to provide and effective management approach for preserving wildland living aesthetics while reducing community ignition potential during a wildland urban interface (WUI) fire. The program can be tailored for the adoption by any community and/or neighborhood association that is committed to ensuring its citizens maximum preparation for wildland fire. The following Community Assessment Report (CAR) is intended to be a resource for residents of Venables Valley for carrying out the recommendations and actions.

The CAR was developed by a trained Local FireSmart Representative (LFR). This assessment addresses the wildfire-related characteristics of Venables Valley. It examines the area's exposure to wildfire as it relates to ignition potential. The assessment does not focus on the specific homes, but examines the community as a whole.

Funding for the Thompson Nicola Regional District – Venables Valley – FireSmart project was provided through the Community Resiliency Investment program and was provided by the Union of BC Municipalities. The grant enabled the regional district to retain the services of Frontline Operations Group to conduct the project.

Community assessment was carried out on September 4, 2019 by Brittany Seibert, LFR.

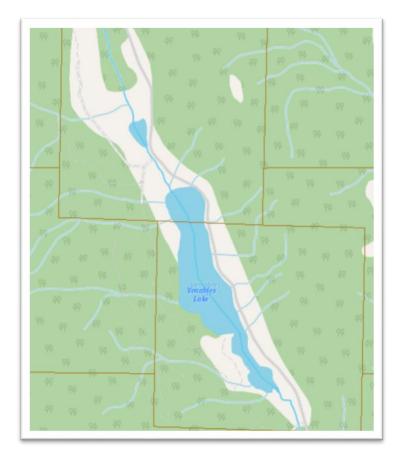


Figure 1 Venables Valley

2.0 Definition of Ignition Zone

Venables Valley is located in a wildfire environment. The wildland areas surrounding the community are typical ecosystems that have developed, historically, from frequent low intensity fires. With the introduction of modern forest protection policies, the typical fire cycle has been interrupted thus contributing to a host of cascading ecological effects including the buildup of forest fuels.

Wildfires will happen in the Thompson Nicola region – exclusion from wildfire is not a choice. In 2017 the province of British Columbia was subjected to one of the worst fire seasons in its history. Over 1.2 million hectares were burnt and roughly 65,000 residents were evacuated. The Thompson Nicola region alone saw one of the most devasting fires of that year, Elephant Hill. The fire discovered on July 6, 2017 continued to burn for another 76 days and consumed over 190,000 hectares. Over the course of the fire, over 120 homes were destroyed.

A house burns because of its relationship with everything in its surrounding home ignition. To avoid a home ignition, a homeowner must eliminate the wildfire's potential relationship with their house. This can be accomplished by interrupting the natural path a fire takes by clearing fuel from the home ignition. To accomplish this, flammable items such as excessive vegetation and flammable debris must be removed from the areas surrounding the structure. This will prevent ignition of fuel sources in proximity of the structure and prevent direct contact of flames with the home. Reducing the volume of fuels and reducing its ability to move vertically will affect the intensity of the wildfire as it nears the home.

Included in this assessment are observations made while visiting Venables Valley. The assessment addresses the ease with which home ignitions can occur under <u>severe</u> wildfire conditions and how these ignitions might be avoided within the home ignition zones of affected residents. Venables Valley residents can reduce the risk of structure loss during a wildfire by taking actions within their home ignition zones — which includes a house and its immediate surroundings within 100 metres (figure 2). Given the extent of these zones, the ignition zones of several homes sometimes overlap, and often spill over onto adjacent public or community land.

The results of the assessment indicate that wildfire behavior and subsequent losses will be dominated by the residential characteristics of this area. The good news is that residents will be able to substantially reduce their exposure to loss by addressing community vulnerabilities. Relatively small investments of time and effort will reap great rewards in wildfire safety.



Figure 2 FireSmart Canada utilizes the concept of priority zones surrounding a home to help residents prioritize their hazard reduction efforts. A home's immediate surroundings (Zones 1 and 1a) are of immediate concern to the homeowner and should be targeted aggressively to reduce ignition hazards to the home.

3.0 Description of the Fire Environment

Wildland fire behavior is influenced by the interaction of three broad environmental factors: fuel, weather and topography. Collectively these factors describe the fire environment and determine the intensity and rate of spread of a wildland fire. A working knowledge of the factors that characterize the fire environment is helpful for building an awareness of hazard mitigation at the site level.

3.1 Fuels

In the context of wildland fire, fuel refers to the organic matter involved in combustion. In Canada, wildland fuels are classified into 16 fuel types within the Canadian Forest Fire Behavior Prediction (FBP) System. The FBP system is informed by the Canadian Forest Fire Danger Rating System (CFFDRS), which is the primary tool to obtain predictive wildfire management intelligence used by agencies across Canada.

When dealing with the wildland-interface environment fuel can extend beyond the surrounding vegetation. Fuels can include a structure's composition, neighboring buildings, vehicles and other combustible materials found around the home – see section 6.3

3.1.1 Fuel Layers

The structure and arrangement of fuels are described in terms of their horizontal and vertical continuity within three broad layers of the fuel complex – ground fuels, surface fuels and canopy (or aerial) fuels (Figure 3). Ground fuels occupy the *duff layer* and the uppermost portions of the soil mineral horizon. In general terms, the duff layer is comprised of decomposing organic material and is found beneath the litter layer and above the uppermost soil mineral horizon (A-horizon). The components of the duff layer

lack identifiable form due to decomposition (as opposed to the *litter layer*, which is composed of identifiable material).

The surface fuel layer begins above the duff layer and extends 2m vertically. Surface fuels are characterized by the litter layer (leaves, needles, twigs, cones, etc.) as well as plants and dead woody material up to a height of 2m. In some cases, surface fuels may act as *ladder fuels* that can carry fire from the surface fuel layer into the canopy layer.

Canopy fuels are the portions of shrubs and trees that extend from 2m above the duff layer, upwards to the top of the fuel complex. Certain tree species, such as several spruce species (Picea sp.) are characterized by branches extending down to the forest floor, whereby these lower branches act as ladder fuels. Other species, particularly those found in drier, fire-maintained ecosystems, such as Ponderosa pine, lack these ladder fuels and form a distinct separation between the surface fuel layer and canopy fuel layer.

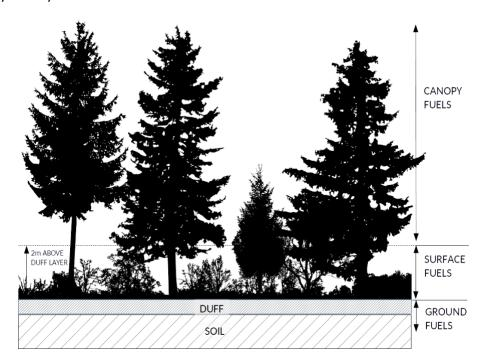


Figure 3 Wildland fuels can be described within three broad fuel layers: Ground fuels, surface fuels (to a height of 2m above the duff layer), and canopy fuels. Canopy fuels are also referred to as aerial fuels

3.1.2 Fuel Size

Wildland fuel can be further described in terms of relative size – so called *fine fuels* and *coarse* or heavy fuels. Fine fuels include leaves and conifer needles, grasses, herbs, bark flakes, lichen, twigs etc. Large branches, downed logs and other large woody material are considered coarse or heavy fuels. Fine fuels have a higher surface area to volume ratio than coarse fuels, and this characteristic influences the rate of drying and ease of ignition.

With a higher surface area to volume ratio than course fuels, fine fuels are more readily influenced by changes in environmental conditions (e.g. relative humidity, wind, precipitation etc.). As well, dead fine fuels react to changes in environmental conditions at a relatively faster rate than green (i.e. live) fine

fuels.

When available to burn, fine fuels ignite more easily and spread fire faster than coarser fuels. This characteristic makes fine fuels particularly susceptible to ignition from firebrands (or embers). Additionally, fine fuels are more susceptible to becoming firebrands – mobile ignition sources – as they are lighter and more easily made airborne. Finally, fine fuels take a shorter time to burn out than coarser fuels.

For any given fuel, the more there is and the more continuous it is, the higher the intensity of the fire will be and the faster the fire will spread.

3.2 Weather

Weather condition affect the moisture content of wildland fuels and influence the rate of spread and intensity of a wildland fire. Weather is the most dynamic element of the fire environment and the most challenging to assess and forecast. There are four main components of weather to consider when discussing wildland fire behavior: wind, temperature, relative humidity and precipitation.

3.2.1 Wind

Wind speed and direction influences the rate and direction of spread of a wildland fire. The application of wind on open flame has the effect of tilting the flame away from the wind, and, in the case of wildland fire, placing the flame into closer proximity (or contact) with downwind fuels thus contributing to fire spread.

Wind can also contribute to a preheating effect on fuel immediately downwind from open flame. Wind hastens the drying process of exposed fuel, with the rate of drying being a function of the surface to volume ratio. Having a relatively higher surface area to volume ratio, fine fuel moisture content is affected to a greater degree by wind when compared to coarse fuel.

Lastly, wind can also influence the ignition of a new wildland fire through its contribution to spotting. Ignited fine fuels – that have become airborne through rising thermal air – can be carried by wind over the course of large distances. These firebrands result in the ignition of new fuels cultivating in new fires.

3.2.2 Temperature and Relative Humidity

Temperature and relative humidity have a close and inverse relationship — as temperature increases, relative humidity decreases. This is because relative humidity is the percent of water vapor in the air compared to what would be present if it were saturated. As air is heated through increasing temperatures, its ability to hold more moisture also increases. However, without the introduction of more moisture the percentage decreases.

rH= Amount of moisture currently in the air x 100

Amount of moisture air can hold

The moisture content of wildland fuel is constantly seeking to equalize with moisture content of the surrounding air. This effect is most pronounced in dead fuel. When the relative humidity is high, dead

fine fuels will readily absorb moisture from the air and conversely, when the relative humidity is low, dead fine fuels will readily give up moisture to the air.

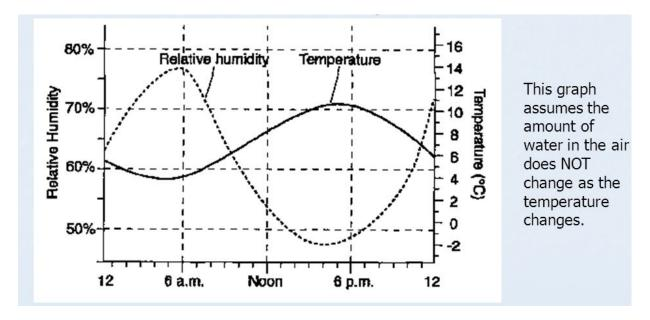


Figure 4 shows the relationship between temperature and relative humidity, as temperatures increase and the overall water content in the air does not change, relative humidity decreases. This affects fire behavior through the increased drying of fuels

3.2.3 Precipitation

The effect of moisture on wildland fuel is dependent on the size and state of the fuel. The moisture content of dead fine fuel is highly reactive to changes in relative humidity, precipitation and wind. Fine fuels require less precipitation to reach saturation than course fuels, and in turn, dry out at a faster rate.

Precipitation's arrival in the form of thunderstorms can inadvertently increase fire behavior, even if for short time. Thunderstorms can generate large influxes in wind through in and out flows, and downdrafts which have adverse effects on fire behavior.

3.3 Topography

In the context of the fire environment, topography refers to the shape and features of the landscape. Of all the topography factors in fire behavior, the primary importance for an understanding of fire behavior is slope. When all other factors are equal, a fire will spread faster up a slope than it would across flat ground. When a fire burns on a slope, the upslope fuel particles are closer to the flame compared to the downslope fuels. This pre-heating effect on upslope fuels contributes to fast upslope fire spread. As well, hot air rising along the slope tilts the flame uphill which further increasing the ease of ignition of upslope fuels.

Topography influences fire behavior principally by the steepness of the slope. However, the configuration of the terrain such as narrow draws, saddles and so forth can also influence fire spread and intensity. Slope aspect (i.e. the cardinal direction that a slope faces) determines the amount and quality of solar radiation that a slope will receive, which in turn influences plant growing conditions and drying rates.

4.0 Site Description

Venables Valley is located approximately 30km south of Cache Creek, BC, just west of the Trans-Canada Highway (HWY 1). The community is also referred to as the Saranagati Village and hosts approximately 25 families. It is difficult to accurately assess the number of dwellings within the community as there are a variety of home types including those that are temporary or mobile.

The community is accessed from the northern and southern Venables Valley Rd. junctions along the Trans-Canada Highway. All roads within the community are gravel and are single lane in many areas. Road systems appear to be looped with multiple access and egress potentials to the highway. As well, local knowledge of back road systems may allow for other options.

All structures feature a variety of ember accumulator features such as complex roof shapes, deck configurations and open (unsheathed) deck constructions and open carports. All structures feature a high degree of vulnerability to ignition of structures and Priority Zone 1 combustibles by wind driven embers. It is unclear as to the configuration of lots and property lines within the community however homes appear to be separated from each other from 30-100m. Most of the natural vegetation on the properties has been retained with little additions of planted trees, hedges and ornamental plants.

4.1 Fuel Type

Classifying fuel complexes in BC according the FBP fuel types is an imperfect process, given the diversity of ecosystems in the province in comparison to the rest of Canada. When considering FBP fuel types for a particular fuel complex, the actual species composition is of less importance than the overall stand structure characteristics. The FBP fuel types referenced below specify. Certain species not found in BC (e.g. red pine and eastern white pine, etc.), however the overall structural characteristics of the fuel types share similarities with the Venables Valley site conditions. Herein lies the challenge of classifying certain BC forest types into a handful of FBP fuels types. In the Venables Valley, the community's perimeter (up to 100m) contains both O1 (open grass) and C7 (Douglas fir) fuel types. There are the occasional pockets of near the lake deciduous and stand densities increase in specific areas of the community.

4.1.1 C7 Fuel Type*

This fuel type is characterized by uneven-aged stands of ponderosa pine (*Pinus ponderosa* Laws.) and Douglas-fir (*Pseudotsuga menziesii* (Mirb.) Franco) in various proportions. Western larch (*Larix occidentalis* Nutt.) and lodgepole pine (*Pinus contorta* Dougl. ex Loud.) may be significant stand components on some sites and at some elevations. Stands are open, with occasional clumpy thickets of multi-aged Douglas-fir and/or larch as a discontinuous understory. Canopy closure is less than 50% overall, although thickets are closed and often dense. Woody surface fuel accumulations are light and scattered. Except within Douglas-fir thickets, the forest floor is dominated by perennial grasses, herbs, and scattered shrubs. Within tree thickets, needle litter is the predominant surface fuel. Duff layers are nonexistent to shallow (<3 cm).

4.1.2 O1 Fuel Type*

The O1 fuel type is characterized by continuous grass cover, with no more than occasional trees or shrub clumps that do not appreciably affect fire behavior. Two subtype designations are available for grasslands; one for the matted grass condition common after snowmelt or in the spring (O1-a) and the other for standing dead grass common in late summer to early fall (O1-b). The proportion of cured or dead material in grasslands has a pronounced effect on fire spread there and must be estimated with care.

*Excerpts from the CFFDRs FBP

4.2 Fire Weather

There is very little information regarding the specific climatic conditions of the Venables Valley community. However, the climatic conditions of the southern and central region of the Thompson-Nicola can be broadly characterized by warm, dry summers and cool winters.

4.3 Topography

Majority of the Venables Valley community is located on the bottom of the valley bed. The valley slopes are northeast and southwest facing, with the denser fuel loading located on the northeast facing aspects. Within exceptions to the few homes built into slope at higher elevations, the overall the community is unlikely to be directly affect by the valley slopes. Those homes built into slope should take into account the increased fire behavior likely to result. Firebrand production from upslope fire growth elsewhere in the valley may pose a risk to the remaining community.

Overall, the main feature of the topography to affect fire behavior will be slope aspect. Fire activity will likely be dictated by daylight hours, with peak burning periods in the morning to occur on east facing slopes and afternoon/evening on west facing slopes.



Figure 5 Satellite imagery of the Venables Valley community

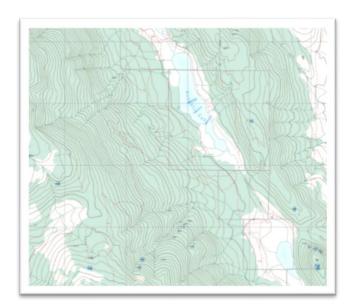


Figure 6 Contour map of Venables Valley

4.4 Human Ignition Potential

There are potential opportunities for human caused ignitions within the community. The most likely scenario would be poorly managed or attended burning on private land – including campfires or burn piles.

5.0 Assessment Process

The Venables Valley community was assessed by Local FireSmart Representative, Brittany Seibert, during her visit on September 4, 2019. The community and adjacent vegetation within a least a 100m radius was assessed and observations were recorded using the FCCRP Community Hazard Assessment Form (see Appendix 2). The assessment process noted a number of attributes that contribute both negatively and positively towards the risk of property damage/loss due to a wildfire event.

As part of the FireSmart project – funded by the TNRD – a FireSmart public talk was given on the same day at a local resident's house in the Venables Valley community. The objective of the talk was to educate home owners on the use of the *FireSmart Site and Structure Hazard Assessment Form* to help identify and prioritize hazards as they relate to wildland fire and their homes. The invitation was open to all members of the community. It was advertised through the TRND's Facebook page and by word of mouth from the Community Champions. There were 10 residents in attendance.

6.0 Observations and Issues

The following observations were noted during the community wildfire hazard assessment. See Appendix 2 to view the entire community wildfire hazard assessment form and notations.

6.1 Roof Assemblies

A home's roof is the largest surface that is the most exposed to embers during a wildfire. Homes with a flammable wood shake roof have a much higher probability of igniting during a wildfire compared to a non-wood roofing system. Homes in the Venables Valley community were seen to have fire-rate roofing materials. With exception to a few outbuildings, roofs appeared to be in good condition with no accumulation of combustible debris. Clean roofs will mitigate the potential of burning debris that may challenge a roof's fire resistance and reduce the chance of igniting another fuel source.

It should be noted the unique characteristic of the community is the variety of home dwellings. Several homes included trailers and make-shift buildings. These unique homes potentially do not have fire-rated "roofs" and mitigation steps may be required to be taken.



Figure 7 Roofs with accumulation of combustible debris pose a risk of igniting the roof itself and other nearby combustibles

6.2 Building Exteriors

Risk factors associated with the exterior surface of a structure are less dependent on the characteristics of the exterior cladding system (e.g. stucco vs. cement board vs. vinyl siding etc.) and more dependent on the likelihood of direct flame contact and/or ember accumulation on the structure. Accumulated fuel along an exterior wall can negate the fire-resistant advantages that any particular exterior cladding system provides, should the fuel ignite (figure 9). The removal of fuel accumulations along any exterior wall should be of much greater concern than the actual composition of the wall itself.



Figure 9 The presence of nearby combustible debris (such as wood pallets, ladders, building materials etc.) and combustible plants pose a high risk to ignition of a building's exterior. Climbing vines — as seen in the photo — pose a risk for vertical fire growth along the building's exterior.

6.3 Nearby Combustibles

In the context of the structure and site hazard assessment, *nearby combustibles* refer to non-vegetative fuel, such as firewood, wood fences, sheds, vehicles etc. Outbuildings are of particular concern if they located within 15m (45ft) of the home. Outbuildings pose a threat to the ignition of a home because they are able to sustain extreme radiant heat for over longer periods of time. As well, the additional risk of firebrand production poses a risk to any nearby structure. Any outbuilding that is located within 15m (45ft) should have FireSmart principles applied to mitigate its potential to ignite.

Firewood is a serious fire threat as it can ignite easily from a wildfire event and will burn intensely once ignited. Often firewood is located near the principal building and is often responsible for igniting interface buildings during a wildfire. It is recommended that firewood be stack a min. 10m away from the home during the wildfire season. A pre-caution to shoulder months as wildfire seasons has shown signs in recent years of burning earlier and later through the calendar year.



Figure 10 Firewood is a risk for home ignition when found within 10m of a structure. This is because of its easy ignitability and ability to sustain high radiant heat for a length of time.

Propane tanks were a common characteristic within the community. Propane tanks surrounded by dense concentrations of vegetation are potential bombs. When the wildland fuels near the tanks burn during an interface fire, the internal pressure of the tank can cause the tank to vent through a relief valve. This will create an intense fire that could ignite nearby combustibles. Propane tanks should be checked regularly to ensure relief are functional. Failure of a relief valve can result in a boiling liquid vapor explosion, which can be catastrophic to both surrounding structures and responding personnel.

Direct flame contact is often thought of as the primary factor in home ignition and subsequent loss. However, recently it has become more apparent that ignition from firebrands is the most likely scenario. Because of this, innocuous items commonly found around the outside of a home may act as a combustible that could ignite the home. Flammable patio furniture (particularly seat cushions), sisal doormats and rats, or even a corn broom leaning against the house are all potential fuels that could ignite from ember accumulation.

6.4 Vegetation

Vegetation is assessed in three concentric zones around a home (Figure 2), with Priority Zone 1 (PZ-1) being the area occupying the first 10m (30ft) around the structure. More recently Zone 1a (PZ-1a), known as the *non-combustible zone*, has been added to distinguish the importance of the first 1.5m (4.5ft) from a structure. The quantity and condition of canopy, ladder and surface fuels are the key factors assessed in regards to vegetation.

In Venables Valley community, the tree species is Douglas fir. There were several deciduous species were seen within the community – particularly along the lake's shoreline. Deciduous species are the recommended vegetation to be planted within the PZ-1(a) as they are naturally resistive to intense wildland fire behavior. This is because the species lacks the ladder fuels for vertical fire growth, maintains a higher moisture content within its leaves, and has smooth, tight bark that makes it difficult

for fire to climb.

Conifer species can pose a significant risk when found within the PZ-1(a). They can offer easily accessible ladder fuels for wildland fire to reach canopy tops, and create large amounts of needle litter sustaining surface fire. The community has made great efforts to remove these ladder fuels and increase the spacing of trees around high priority areas within the community. These efforts will greatly reduce fire behavior intensities and make suppression efforts more manageable and effective.





Figure 8 Efforts made by the community to reduce both vertical and horizontal continuity will effectively help to keep fire behavior intensities down should a wildfire move though the community.

Some homes within the Venables Valley community have overlapping zones – mainly the outer zones. Overlapping zones is a common characteristic of higher-density WUI areas and it reinforces the view that many individual FireSmart efforts can increase the overall wildfire resilience of the entire neighborhood. Unfortunately, the same holds true when one (or more) homes aren't FireSmart and pose a threat to adjacent homes that are.



Figure 9 Example of the fuel type transition from O1 to C7 within the Venables Valley community

7.0 Recommendations

FireSmart seeks to create a sustainable balance that will allow communities to live safely while maintaining environmental harmony in a wildland urban interface (WUI) setting. Homeowners already balance their decisions about fire protection measures against their desire for certain flammable components on the properties. It is important for them to understand the implications of the choices they're making. These traces directly relate to the ignitability of their home ignition zones during a wildfire.

A home owner/community must focus attention on the home and surrounding area and eliminate the fires potential relationship with the house. This can be accomplished by disconnecting the house from high and/or low-intensity fire that could occur around it, and by being conscious of the devastating effects of wind driven embers.

The following section of this report provides recommendations for consideration by the Venables Valley community concerning wildfire safety issues that were identified as priorities during the assessment:

- Removal of conifers and combustible plants within the Non-Combustible (0-1.5m) and Zone 1
 (1.5-10m) will significantly reduce the fire hazard rating for structures and properties within the
 community. Refer to the FireSmart Landscaping Guide for recommended plants within these
 zones.
 - Should there be reluctance on the complete removal of these species particularly with standing conifers – removal of ladder fuels and any branches in contact with the home will be required. It is also highly recommended to increase the horizontal spacing to 3m.
- Personal items such as trailers/RVs, recreational vehicles, tools, building materials, etc. are all
 considered combustible and should be stored appropriately or removed from zone 1 (>10m
 from home).
- Neighboring buildings such as sheds or detached garages located within 15m of the home should also be considered as a fuel source. It is recommended that they also have FireSmart mitigations done to and around them to prevent ignition.
- Treatment of conifer density and ladder fuels in Zone 2 (10-30m) and Zone 3 (30-100m) amongst should focus on removing ladder fuels up to 2m in height and thinning conifer stands 3m spacing.
 - Any priority zone (up to 100m away from a home) that falls onto crown land should be assessed by a qualified professional to determine the next course of action.
- Homes with firewood stacks are reminded during wildfire season to have wood stacked a min.
 of 10m away from the structure. Firewood may be move closer to the home during times of low
 wildfire threat (i.e. winter). During the shoulder months homeowners should be aware of
 changing conditions as wildfire seasons have demonstrated both early and late burning periods
 in a calendar year.

- Propane tanks should have a 3m fuel free zone established around them. Their relief valves should be tested for functionality and pointed away from structures. If possible, propane tanks should be relocated a min. 10m away from the home.
- When fire weather is severe and the home is unoccupied, homeowners should remember not to leave flammable items outside. This includes rattan doormats, flammable patio furniture, children's toys and trash cans.

It is recommended that the community come together to create FireSmart Community Plan regardless of the community's intention to seek FireSmart Community Recognition status. A FireSmart Community Plan is generally a simple action plan, comprised of at least three agreed-upon, doable action items that will improve a community's wildfire readiness. The Community Plan can be modified with the passage of time and renewed with each new wildfire season.

8.0 Successful FireSmart Mitigations

When adequately prepared, a house can likely withstand a wildfire without the intervention of the fire service. Further, a house and its surrounding community can be both FireSmart and compatible with the area's ecosystem. The FireSmart Communities program is designed to enable communities to achieve a high level of protection against wildfire loss even as a sustainable ecosystem balance is maintained.

Other than the replacement of an unrated wood roof or replacing a flammable deck, most FireSmart hazard mitigations around the home are inexpensive and straightforward. In many ways, hazard mitigation and spring yardwork go together and can be scheduled as such. Most often it is the small things that a homeowner attends to that can make a big difference in whether their home will survive during a WUI fire. The following are good examples of small steps that homeowners within the Thompson Nicola Regional District have put in place that make their homes – and subsequently their community – more resilient to wildfire:

8.1 Fire-Resistant Roofing

Replacing a roof is one of the single-most expensive FireSmart improvements. The combination of a rate roof that is free of fuel accumulations is a big step to improving the survivability of a home during wildfire event.



Figure 10 Fire-rated roofing material is proven to be highly resilient against home ignition during a wildfire event. Roof design can also contribute to mitigation of debris accumulation by minimizing valleys and pinch point where debris can be captured

8.2 Landscaping

Simple landscaping changes to one's respective Zone 1 can make all the difference in preventing home ignition. Replacing bark mulch with rock, replacing conifers with deciduous, and utilizing low flammable plants within gardens are all great steps one can make towards increasing their home's resiliency. Maintaining a green lawn is the best standard however, a mowed lawn is still a fire-resistant lawn – grasses shorter than 10cm are less likely to burn intensely. Removal of dead leaves and pine needle litter will also help to reduce fuel sources within the yard.



Figure 11 This home demonstrates several FireSmart landscaping attributes. The gravel provides a non-combustible surface creating a break from direct flame contact to the home. Conifers have been removed up to 10m away and ladder fuels have been cleared. Leafy, deciduous plants are the preferred vegetation to be found in zone 1.

9.0 Next Steps

After reviewing the contents of this assessment and its recommendations, it is up to the Venables Valley community to determine whether or not they will implement the recommendations. The recommendations and FireSmart guidelines noted above are proven and time-tested to be effective in reducing the risk of wildfire losses. It is believed that there is great potential for the community and its residents to work together to reduce the wildfire threat quickly and substantially by acting to mitigate priority issues.

Should the Venables Valley community wish to seek FireSmart Community recognition status it is encouraged for them to contact the Local FireSmart Representative and to also create a FireSmart Board. A FireSmart Board is a multi-disciplinary group of volunteer representatives of the neighborhood or community who are responsible for driving the FireSmart initiative in their community and ensuring the recognition criteria are met.

If the report and the recommendations are accepted and recognition will be sought, the Venables Valley FireSmart Board will create agreed-upon, area-specific solutions to the FireSmart Community Assessment Report recommendations to prepare a FireSmart Community Plan in cooperation with their Local FireSmart representative and local fire agency personnel who may be acting as advisers.

If Venables Valley seeks to achieve the national recognition as a FireSmart Community, the following standards should be incorporated into its FireSmart Community Plan:

- Sponsor a local FireSmart Board that maintains the FireSmart Community program and recognition status
- Continue to work with the Local FireSmart Representative or enlist the assistance of a WUI specialist to complete a FireSmart Community Plan which identifies agree-upon, achievable local solutions
- Invest a minimum of \$2.00 annually per capita in its local FireSmart Events and activities and activities (work done by municipal employees or volunteers*, using municipal or other equipment, can be included, as can provincial/territorial grants dedicate to that purpose).
- Hold a FireSmart Event (e.g. FireSmart Day) each year that is dedicated to a local FireSmart project.
- Submit an application form or annual renewal application form with supporting information to FireSmart Canada. This application or renewal process documents continuing participation in the FireSmart Communities Program with respect to the above criteria.

10.0 Signature of Local FireSmart Representative

| Signed: | Date signed: | |
|------------------|------------------|---|
| Brittany Seibert | October 25, 2019 | Brittany Seibert, LFR Frontline Operations Group, Ltd. Brittany@frontlineops.ca |
| | | |

^{*} Volunteer hours are calculated at a rate of \$21 per hour or at the rate of service being voluntarily given

APPENDIX 1: Resources

• FireSmart Canada

https://www.firesmartcanada.ca

• FireSmart British Columbia

https://firesmartbc.ca

• FireSmart Begins at Home Assessment

https://firesmartbc.ca/wp-content/uploads/2019/07/FireSmart-Home-Assessment.pdf

• FireSmart Canada Community Recognition Program (FCCRP)

https://firesmartbc.ca/resource/how-to-apply-for-the-firesmart-canada-community-recognition-program-fccrp/

https://firesmartbc.ca/wp-content/uploads/2019/01/FCCRP-Application-Form-1.pdf

FireSmart Guide to Landscaping

https://www.firesmartcanada.ca/mdocs-posts/firesmart-guide-to-landscaping/

APPENDIX 2: Community Wildfire Hazard Assessment form



This Community Wildfire Hazard Assessment form provides a written evaluation of the overall community wildfire hazard – the prevailing condition of structures, adjacent vegetation and other factors affecting the FireSmart status of a small community or neighbourhood. This hazard is based on the hazard factors and FireSmart recommended guidelines found in FireSmart:

Protecting Your Community from Wildfire (Partners in Protection, 2003) and will assist the Local FireSmart Representative in preparing the FireSmart Community Assessment Report. NOTE: Mitigation comments refer to the degree to which the overall community complies or fails to comply with FireSmart recommended guidelines with respect to each hazard factor

| Community Name: Venables Valley | | Date: (mm/dd/yyyy) September 4, 2019 |
|--|-------------------|---|
| Assessor Name: Brittany Seibert | | Accompanying Community Member(s): Jim Macan |
| Hazard Factor | Ref | Mitigation Comments |
| 1. Roof Assemblies | | |
| a. Type of roofs ULC rated (metal, tile, asphalt, rated wood shakes) unrated (unrated wood shakes) | 2-5 3-21 | Most homes have fire rated roofs; however, the community is unique in what structures community members live in (ie trailers, etc), therefore several "dwellings" are without fire rated roofs |
| b. Roof cleanliness and condition * Debris accumulation on roofs/in gutters; curleddamagedormissing roofing material; or any gaps that will allow ember entry or fire impingement beneath the roof covering | 2-6 | Roofs appear overall to be free and clear debris, condition/age of roofs are mixed |
| 2. Building Exteriors | | |
| 2.1 Materials | | |
| a. Siding, deck and eaves | 2-7 2-8 2-9 | There is a lot of variance with home sidings with both rated and non-rated materials; some homes are seen with decks made of various materials and design; homes are seen with both open and closed eaves. |
| b. Window and door glazings (singlepane, sealed doublepane) | 2-10 | It is assumed the newer, standard homes are built with doubled paned windows. Due to the community being conscious of environment there is a chance windows may be tempered for increase insulation. Several older, basic structures as well as alternative (ie: trailers) were seen and potentially have single paned |

| c. Ember Accumulator Features (scarce to abundant) | All structures have a variety of ember accumulator features including roof shapes, deck configurations, open and unsheathed deck construction and gutters |
|---|--|
| * Structural features such as open eaves, gutters, unscreened soffits and vents, roof valleys and unsheathed crawlspaces and under-deck areas | |
| d. Nearby Combustibles – firewood, fences, outbuildings | Firewood is present within community. Community is conscious of the distance of the fire wood from homes. Reminder during wildfire season to have firewood away from homes. Some outbuildings seen within community. |

| Hazard Factor | Ref | Mitigation Comments |
|---|-----------------|--|
| 3. Vegetation | | |
| 3.1 PZ-1: Vegetation - 0 - 10m from str | ucture | |
| a. Overstory forest vegetation (treated vs. untreated) | 2-14 | Both conifer, deciduous and "none" were seen in the community. |
| b. Ladder fuels (treated vs untreated) | 2-17 | There was very little for added vegetation with in the non-combustible zone (0-1.5m). Only one home seen with climbing vines along building's exterior. |
| c. Surface fuels-includes landscaping mulches and flammable plants (treated vs untreated) | 2-16 | Mainly well-kept lawns (short growing) around the homes. |
| 3.2 PZ-2: Vegetation - 10 - 30m from s | tructure | es Page Reference 3-9 |
| a. Forest vegetation (overstory) treated vs untreated | 2-14 | Continuous conifer on the west side of community and separated conifer on east side of community. Douglas fir and ponderosa pine. |
| b. Ladder fuels treated vs untreated | 2-17 | Several yards have been treated with ladder fuels and horizonal spacing - ongoing effort. Areas not currently treated, low lying branches of immature trees. Mature trees have branches over 2m high |
| c. Surface fuels treated vs untreated | 2-16 | Grass |
| 3.3 PZ-3: Vegetation - 30 - 100m from stru | ctures F | Page Reference 3-13 Provide mitigation comments on the prevailing PZ3 fuel type |
| a. Lightfuel-deciduous-grass, shrubs | 2-16 | Grasses through community. O1 field seen at the south end of community |

| Hazard Factor | Ref | Mitigation Comments |
|---|------|---|
| b. Moderate fuel - mixed wood – light to moderate surface and ladder fuels, shrubs | | Ladder fuels mainly due to low lying branches of immature conifers in combination with tall grasses. As community rises in elevation ladder fuels increase to down trees (jack pots) as well. |
| c. Heavyfuel-coniferous-moderate to heavy surface and ladder fuels, shrubs | 2-14 | West: Dense C7 on lower slope, C4 – 5 (?) on upper slope East: Separated C7 and dense C7 Deciduous seen along lake shoreline. |
| d. Logging slash, dead/down fuel accumulations | 2-16 | N/A; private wood lot seen onsite |
| e. Diseased forest—without foliage vs with foliage | | N/A |
| f. Fuelislands within community - treated vs untreated | | N/A |
| 4. Topography | | |
| 4.1 Slope (within 100m of structures) | 0.40 | |
| a. Slope - Flat or < 10 %, 10 – 30% or >30% | 2-19 | 20-30% |
| • | • | on on slope Provide mitigation comments on items a – c as applicable |
| a. Setbackfromtopofslope>10m,or bottom of slope – valley bottom. b. Buildings located mid-slope c. Setback from top of slope <10m, or upper slope | | Majority of community located on valley bottom. However, several homes in the community are located at mid slope, both on natural benches and built into slope. |

| Hazard Factor | Ref | Mitigation Comments |
|---|---------|--|
| 5. Infrastructure - Access / Egress, R | | |
| , | , | t Recommended Guideline? |
| a. Single Road or Looped Road | 3-28 | Road through community leads both north HWY 1 (to cache creek) and south HWY 1 (to spences bridge), road within community encircles the lake. Back roads within community (known by residents) lead down other valley systems. Roads are dirt and mainly single lane (able to pass on shoulders) |
| 5.2 Roads- width, grade, curves, bridge | es and | turnarounds |
| a. To FireSmartRecommended Guideline? | 3-30 | N/A |
| 5.4 Fire Service Access / Driveways - 0 | Grade. | Width/Length, Turnarounds |
| a. To Fire Smart Recommended Guideline? | 3-30 | N/A |
| 5.5 Street Signs / House Numbers | | |
| a. To FireSmartRecommended Guideline? | 3-30 | N/A |
| 6. Fire Suppression - Water Supply, I | Fire Se | rvice, Homeowner Capability |
| 6.1 Water Supply | | |
| a. Fire Service water supply – hydrants, static source, tender or no water supply | 3-32 | Lake would be water source |
| 6.2 Fire Service | l | |
| a. Fire Service < 10 minutes or > 10 minutes, no fire service | 2-25 | No FD; Kamloops IA and UC, Lytton UC, Lillooet IA |
| 6.3 Homeowners Suppression Equipme | ent | |
| a. Shovel, grubbing tool, water supply, sprinklers, roof-top access ladder | 3-28 | Basic suppression tools, some homes equipped with sprinklers. |

| Hazard Factor | Ref | Mitigation Comments |
|-------------------|------|---------------------|
| i iazai u i actoi | IVEI | Mitigation Comments |

| 7. Fire Ignition and Prevention - Utilities, Chimneys, Burn Barrel / Fire Pit, Ignition Potential 7.1 Utilities a. To FireSmartRecommended Guideline? 7.2 Chimneys, Burn Barrel / Fire Pit |
|--|
| a. To Fire Smart Recommended Guideline? |
| Guideline? |
| |
| 7.2 Chimneys, Burn Barrel / Fire Pit |
| 7.2 Chimneys, Burn Barrel / Fire Pit |
| 7.2 Chimneys, Burn Barrel / Fire Pit |
| 712 Offining John Barrott File File |
| a. To Fire Smart Recommended 2-22 N/A |
| Guideline? |
| |
| |
| 7.3 Ignition Potential Provide mitigation comments on items a – d as applicable |
| a. Topographic features adversely 2-21 Valley aspects are northwest and southeast. Fires activity most likely to be dictated by daylight (ie: |
| affect fire behaviour increased activity on east aspect during morning and west during the afternoon/evening). |
| b. Elevated probability of human or Valley winds |
| natural ignitions C7 fine fuels, home located on slope likely to be affected by increased fire behaviour. |
| c. Periodic exposure to extreme fire |
| weather or winds d. Other |
| |
| General Comments |
| Road width cause for concern for evacuation, suggested that community planning should include planning appropriate evacuation routes to |
| ensure traffic flows in same direction |
| charte dame nows in same an ección |
| |
| |
| |
| |
| |
| |
| |